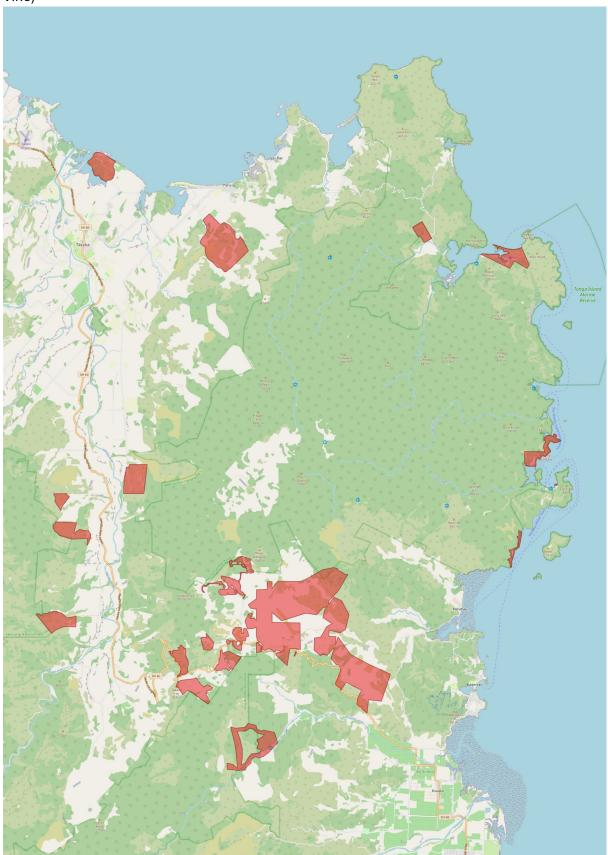




Mapped Area: Takaka Hill Community Project, ATNP (Site-led area), and ATNP Halo (Project De-Vine)

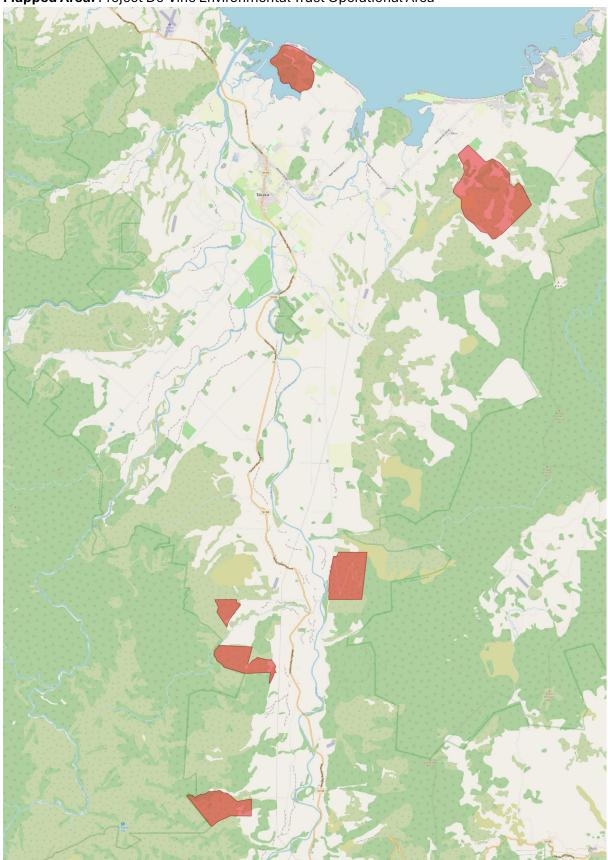


Map background courtesy of OpenStreetMap and its contributors





Mapped Area: Project De-Vine Environmental Trust Operational Area

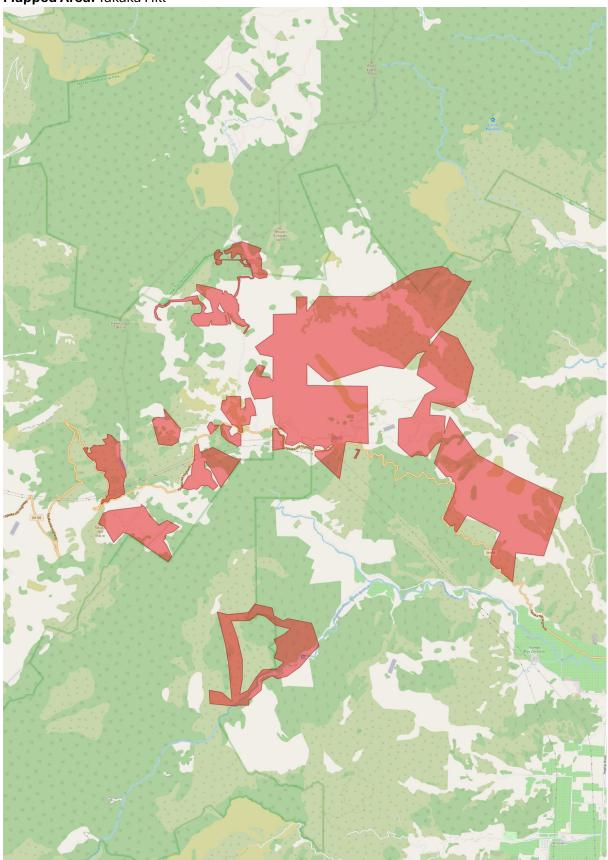


Map background courtesy of OpenStreetMap and its contributors





Mapped Area: Takaka Hill

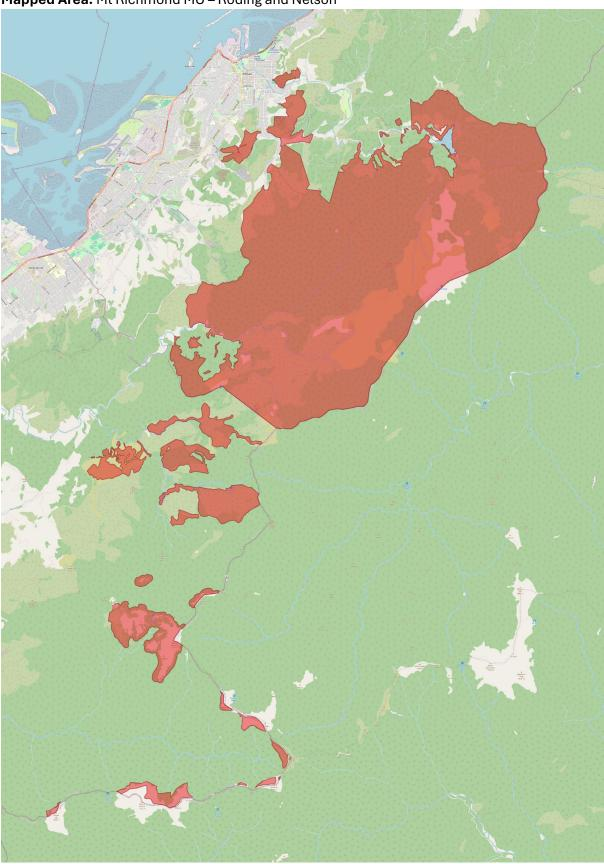


 $\label{thm:map:contributors} \mbox{Map background courtesy of OpenStreetMap and its contributors}$



Map 4.31

Mapped Area: Mt Richmond MU – Roding and Nelson

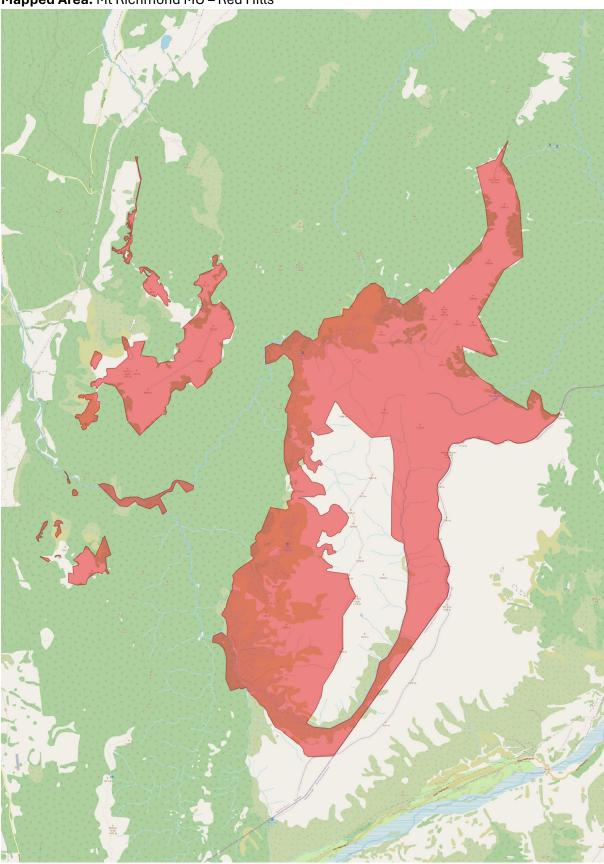


Map background courtesy of OpenStreetMap and its contributors





Mapped Area: Mt Richmond MU – Red Hills



 $\label{thm:map:contributors} \mbox{Map background courtesy of OpenStreetMap and its contributors}$